9-20-2018

North Corktown Openspace Design Charrette

Team 1: Paul, Will, Wai Ming, Olivia

- Preserve interior fabric of residential neighborhoods, allow single family development
- Develop Multi-Family or Mixed Use Along main corridors
 - o Keep Rosa Parks less congested
- Preserve Owens School
- Create a neighborhood Arts Center
- Preserve space for Meadows and Natural Habitats for animals and migrating birds
- Use Ash Street as East West Greenways
- Create pedestrian pathways to Michigan Ave.
- Add bioswales for stormwater drainage on every block
- Allow higher density development on Martin Luther King Blvd
- Discourage Casino Traffic on Temple, as it is residential

Team 2: Trisha, Kate, Rhonda, Jeff

- Preserve interior fabric of residential neighborhoods, allow single family development
- Put a "speed table" or other traffic calming infrastructure on Rosa Parks
- Clean out / develop alleyways
- Develop commercial on bigger streets
- 3 stories max height
- Buffer freeways
- Use 14th street as a connection, including interpretive arts projects and add more commercial development
- Make Pedestrian Overpass Connections More Pedestrian Friendly
- Add public art to greenspaces

NORTH CORKTOWN **CHARRETTE:** OPEN SPACES AND DEFINING EDGES



charrette (shar-ette') n. 1. A small cart. 2. A collection of ideas. During the 19th century, students of l'Ecole des Beaux Arts in Paris would ride in the cart sent to retrieve their final art and architecture projects. While en route to the school in the cart, students frantically worked together to complete or improve these projects. The meaning of the word has evolved to imply a collection of ideas or a session of intense brainstorming. 3. An intensely focused activity intended to build consensus among participants, develop specific design goals and solutions for a project, and motivate participants and stakeholders to be committed to reaching those goals. Participants represent all those who can influence the project design decisions.

AGENDA

The City of Detroit is set to embark on creating a framework for growth and opportunity for the Greater Corktown area. Ford Land's investment in the neighborhood is certain to accelerate the pace of expected growth. North Corktown, while welcoming of the Ford investment into the Greater Corktown area, has expressed a desire for a balanced approach development in the in public and under utilized lands in the neighborhood.

6:00-6:05 - Welcome and Introductions

6:05-6:15 - Review of the Agenda

6:15-6:20 - Establishing Teams and Team Spokespersons

6:20-7:10 – TEAMWORK

7:10-7:25 - Report Out

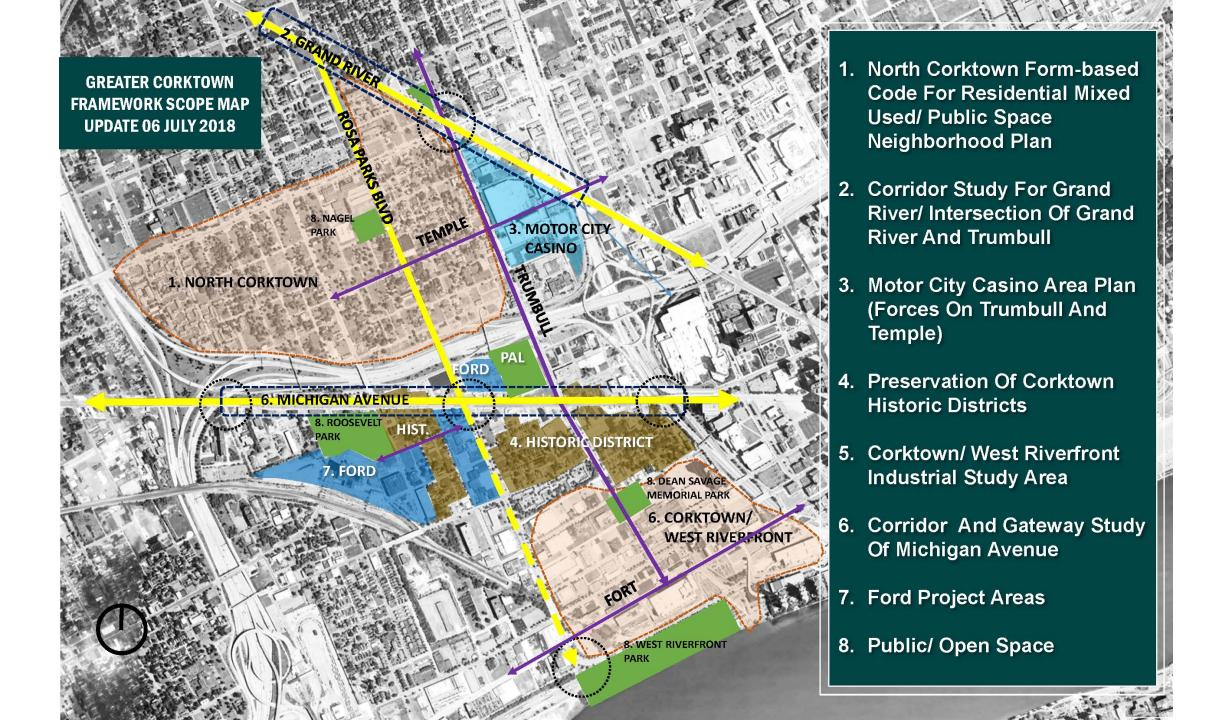
THE CHARRETTE

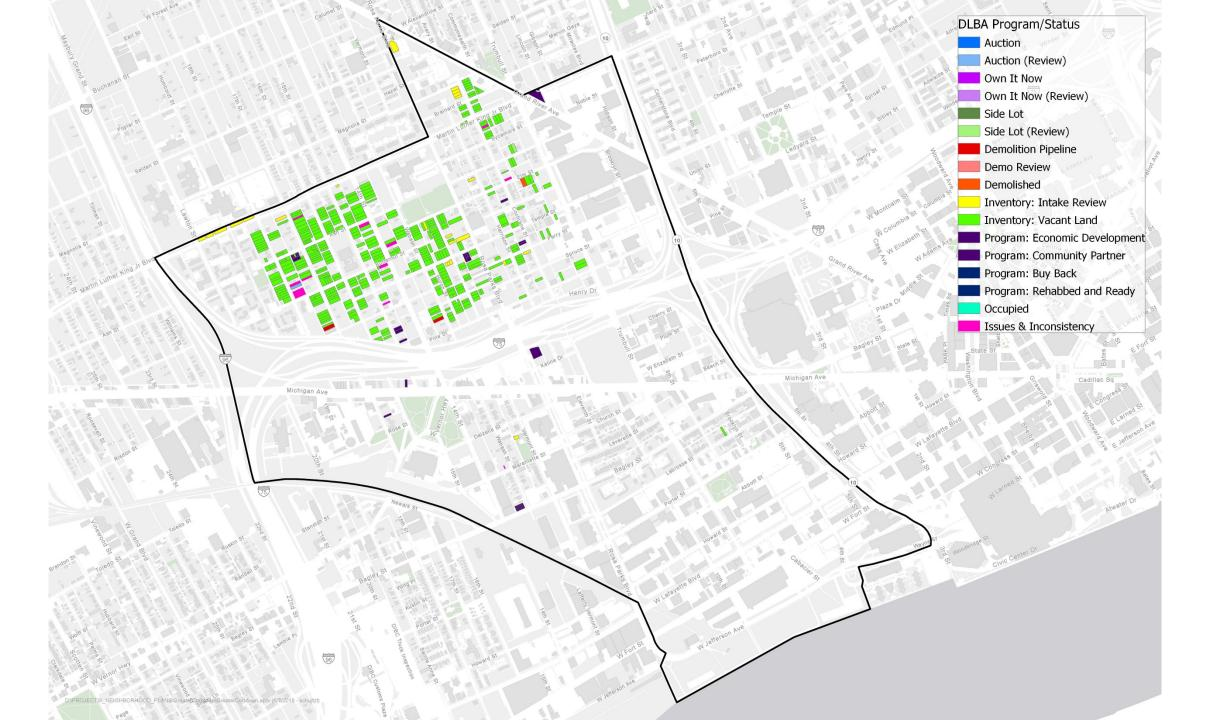
1.Define Open Space

- a) What does it mean to North Corktown?
- b) What areas should be preserved, what should be open to different land-uses?

2.Informing and Forming Open Space - Define the Edge

- a) Development scale, density
- b) Connections access via car and mass transit, bicycle, walking





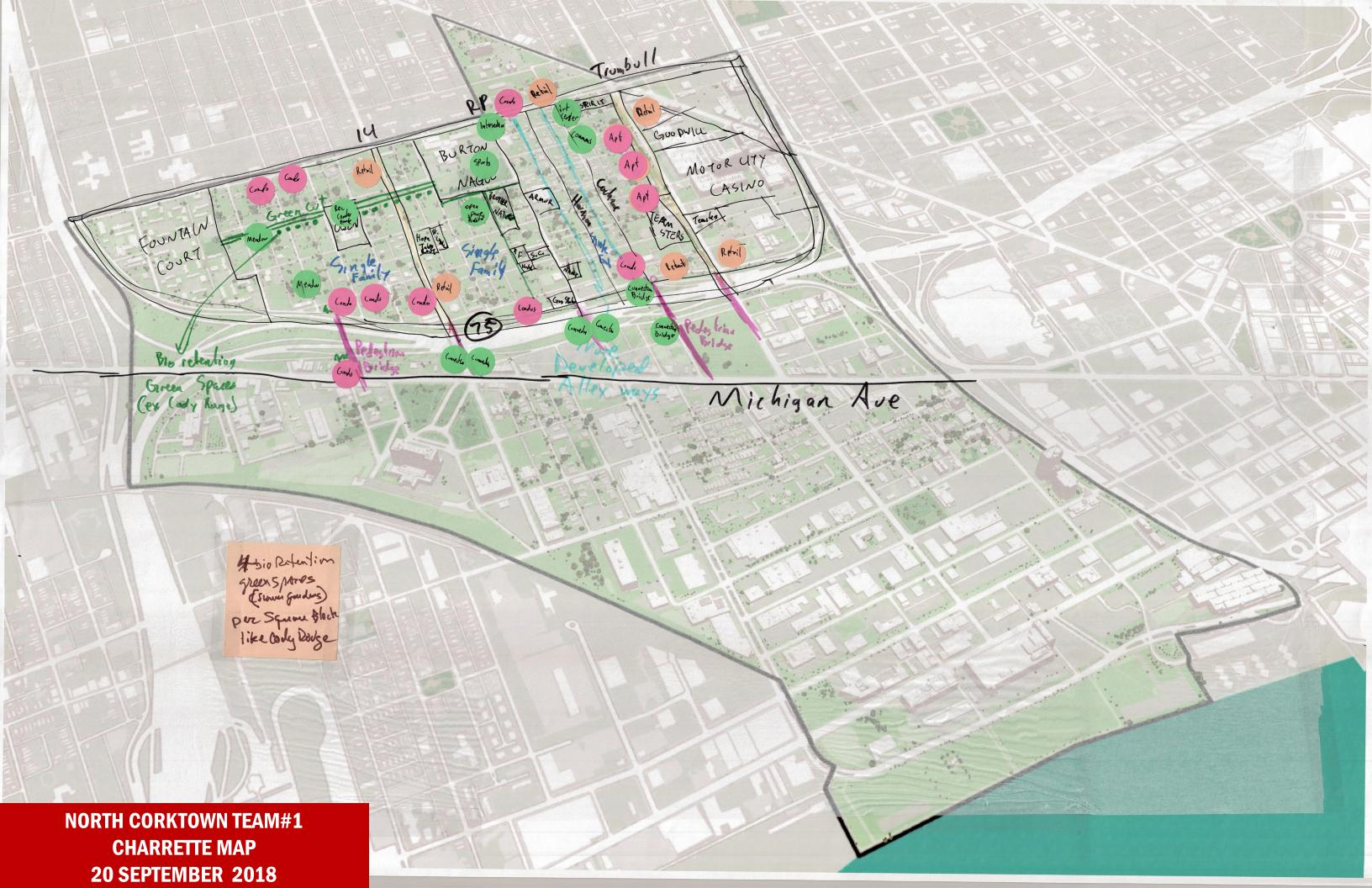


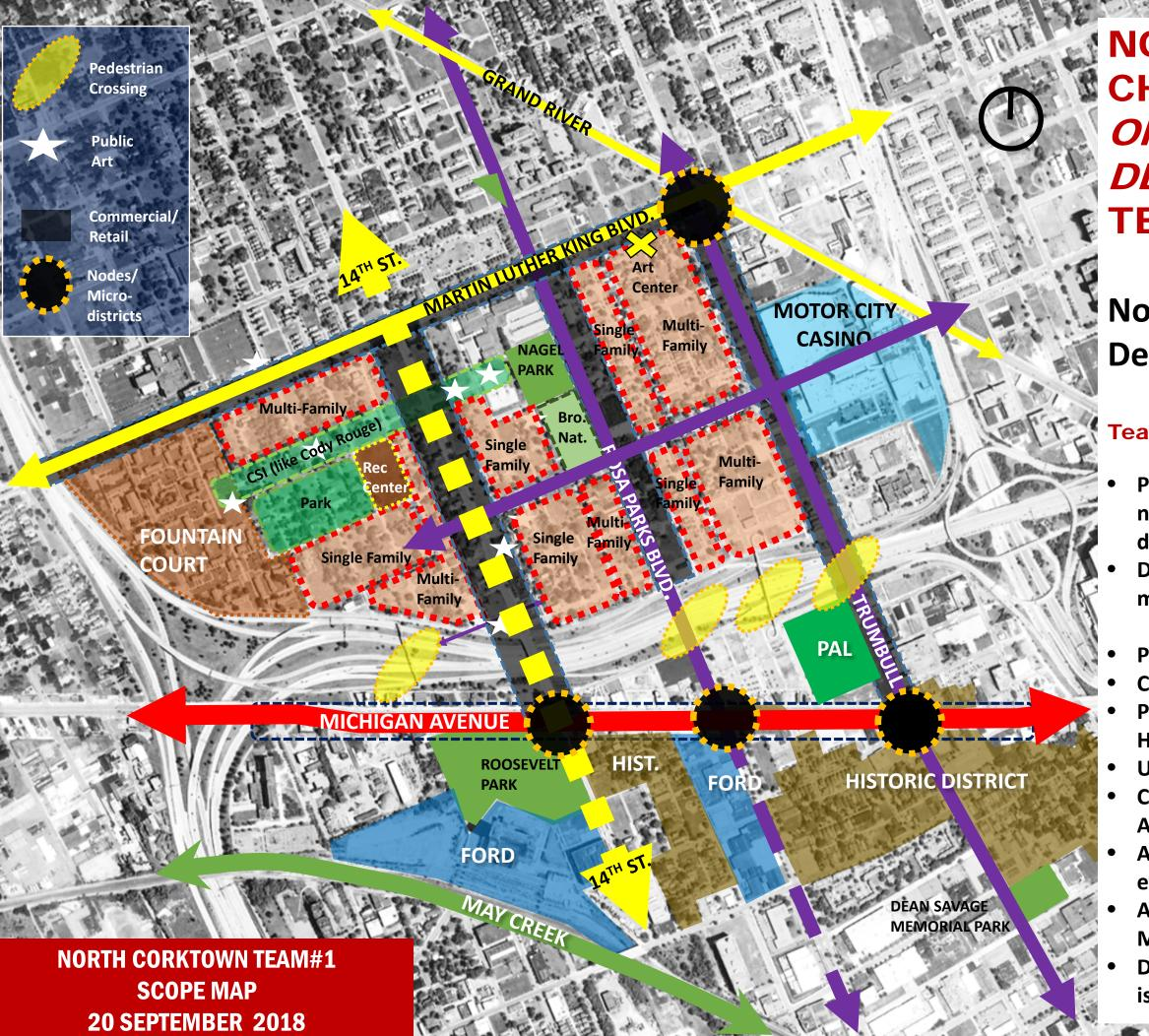










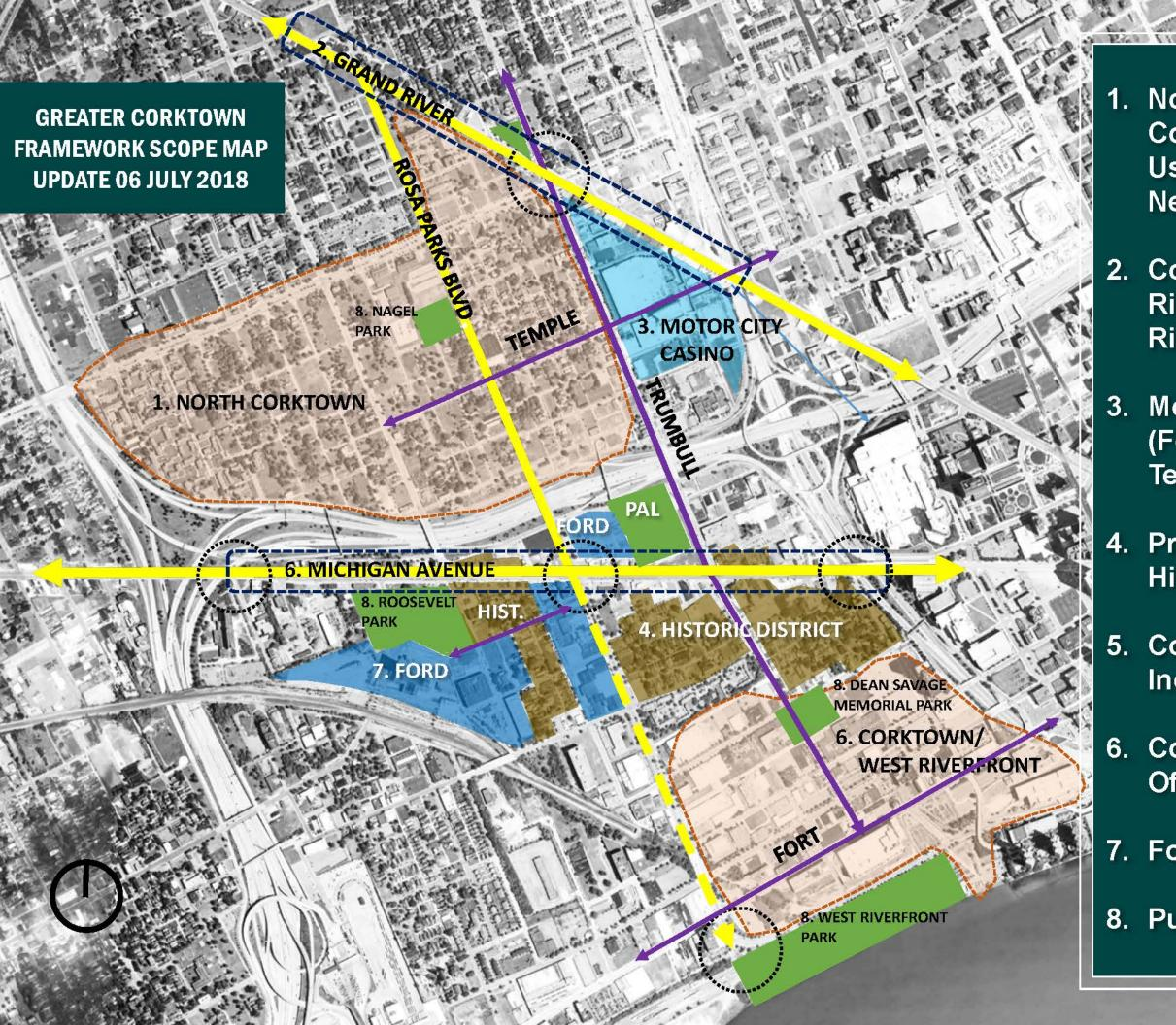


NORTH CORKTOWN CHARRETTE: OPEN SPACES AND DEFINING EDGES TEAM 1

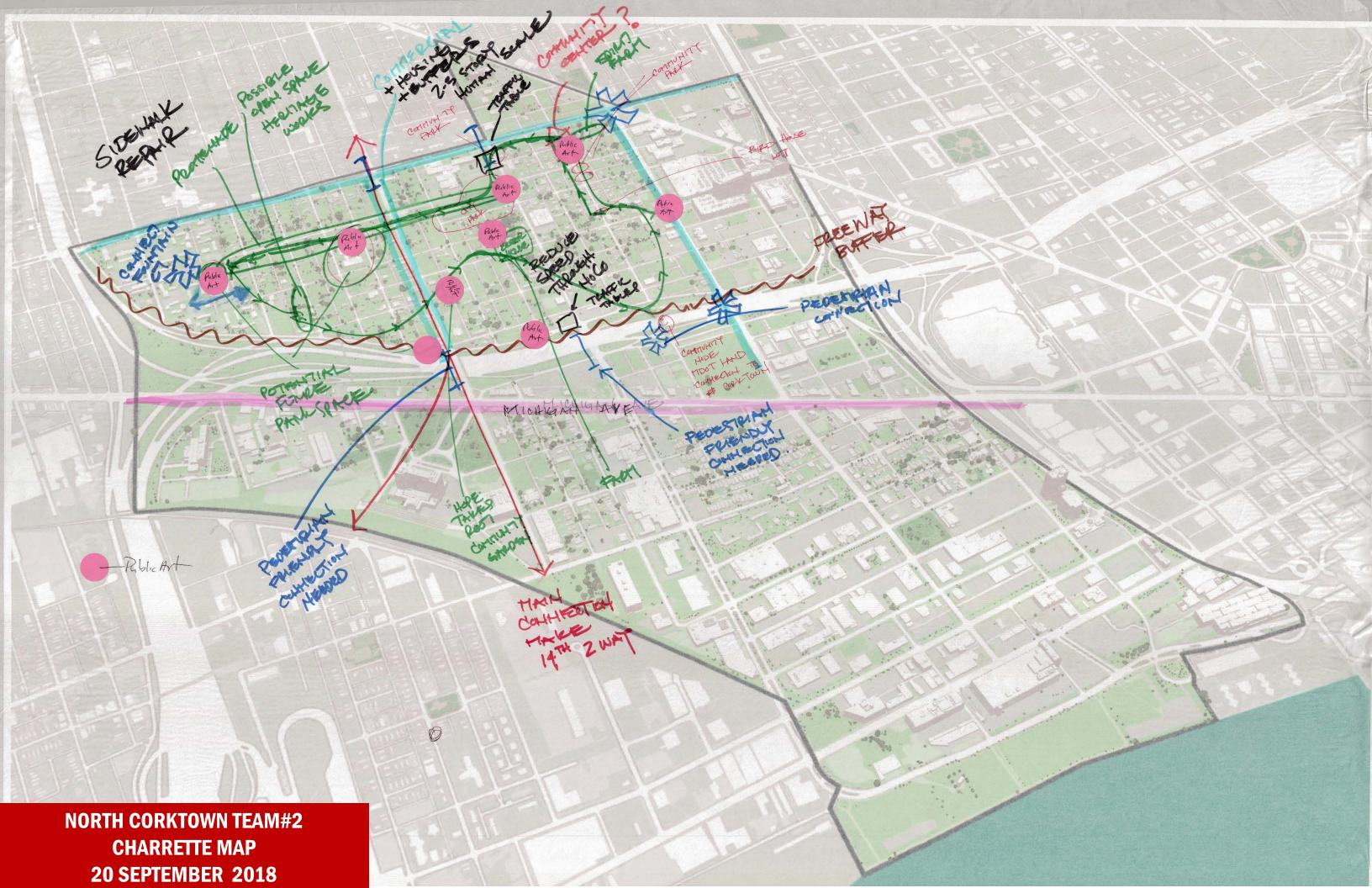
North Corktown Openspace Design Charrette

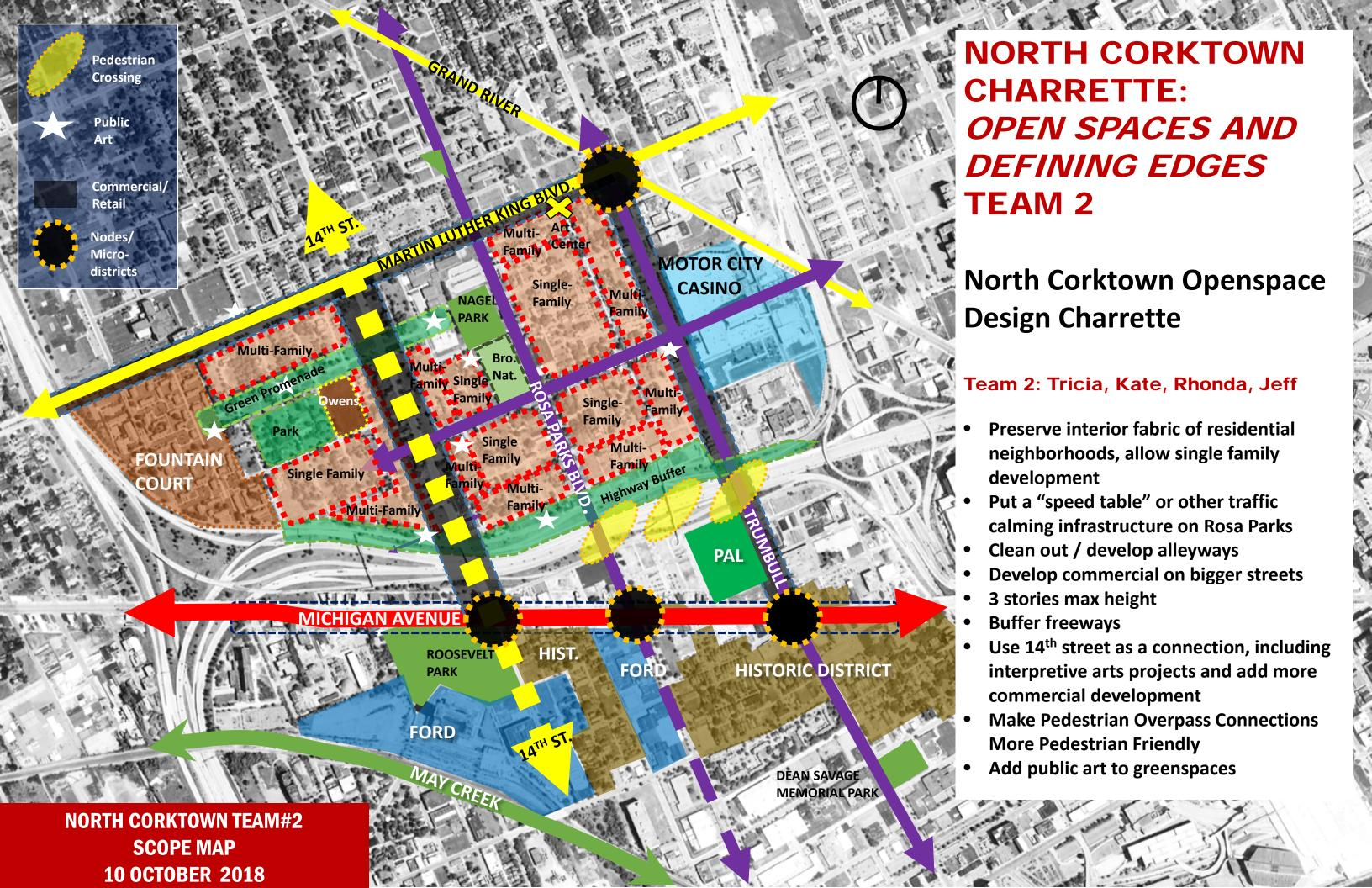
Team 1: Paul, Will, Wai Ming, Olivia

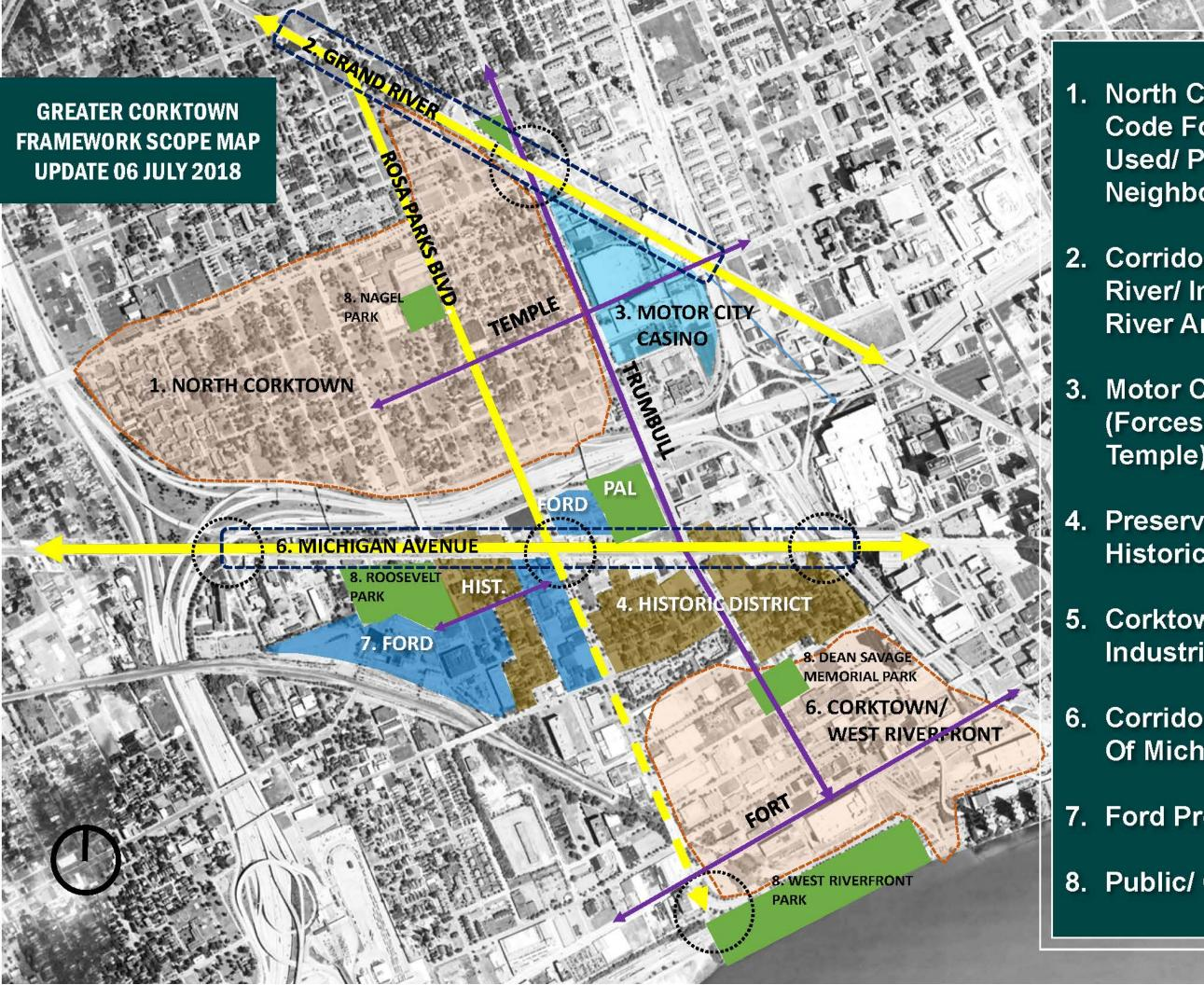
- Preserve interior fabric of residential neighborhoods, allow single family development
- Develop Multi-Family or Mixed Use Along main corridors
 - Keep Rosa Parks less congested
- Preserve Owens School
- Create a neighborhood Arts Center
- Preserve space for Meadows and Natural Habitats for animals and migrating birds
- Use Ash Street as East West Greenways
- Create pedestrian pathways to Michigan Ave.
- Add bioswales for stormwater drainage on every block
- Allow higher density development on Martin Luther King Blvd
- Discourage casino traffic on Temple, as it is residential



- North Corktown Form-based Code For Residential Mixed Used/ Public Space Neighborhood Plan
- 2. Corridor Study For Grand
 River/ Intersection Of Grand
 River And Trumbull
- 3. Motor City Casino Area Plan (Forces On Trumbull And Temple)
- 4. Preservation Of Corktown Historic Districts
- 5. Corktown/ West Riverfront Industrial Study Area
- 6. Corridor And Gateway Study Of Michigan Avenue
- 7. Ford Project Areas
- 8. Public/ Open Space







- North Corktown Form-based Code For Residential Mixed Used/ Public Space Neighborhood Plan
- 2. Corridor Study For Grand River/ Intersection Of Grand River And Trumbull
- 3. Motor City Casino Area Plan (Forces On Trumbull And Temple)
- 4. Preservation Of Corktown Historic Districts
- 5. Corktown/ West Riverfront Industrial Study Area
- 6. Corridor And Gateway Study Of Michigan Avenue
- 7. Ford Project Areas
- 8. Public/ Open Space

NORTH CORKTOWN	
OPEN SPACE: 9-20-20	18
TEAM 1: PAUL, WILL, WAIMING, OUI	11 /
Focus: Green: Dantes/10000 A	
Focus: Green: Powls/Open Orange: Rolad F.	ink Con
(I) (WI) - Preservo ZT	
- Art Contor	
-Rosa Parts-less congested	
-Art Center	
- Art Center - Owers School - Meadows, Natural Habital	
(leadous, Northead Habital	
Greenways (Ash SH) (Wabush)-Er Boswales (U	487>
- Bablin las (11	
- M/t - hubier stansit every block)	
-Bosweles (you every block) -Mlk-higher dansity -Discovrage Traffic on Temple (casino)	P 18
The state of the s	Nocce)

7

Teem L'. Trisha, Kate, Rhonda, Jeff - Marked Green-space + Artery Connections - Breed table on Rosa Pouts. Temple Street, discourage Traffic East-West Greenway - Commercial on bigger streets 2.3 Stories Mas. : buffer freeways. - 14th as Connection/ interpretive arts projects Pedestrian Overpoisses: more pedestrian Friendly - Aced Public Art InGreenspaces